

Sheringham Shoal and Dudgeon Offshore Wind Farm Extension Projects

Book of Reference - Schedule of Changes

Revision A

Deadline 5 June 2023

Document Reference: 4.1.2









Page 2 of 24

Title:	Title:					
Sheringham Shoal and Dudgeon Offshore Wind Farm Extension Projects Examination submission Book of Reference - Schedule of Changes						
PINS document r	no.:4.1.2					
Document no.: C	282-DM-Z-GA-00011					
Date:	Date: Classification					
June 2023	Final					
Prepared by:						
Dalcour Maclare	n					
Approved by:		Date:				
Ebru Tatlidil Ge	e, Equinor	June 2023				



Page 3 of 24

Book of Reference - Schedule of Change	ok of Reference - Schedule of Ch	ange	95
--	----------------------------------	------	----

Doc. No. C282-RH-Z-GA-00011 4.1.2

Rev. A

Table of Contents

1 Book of Reference - Schedule of Changes10

Classification: Open Status: Final



Glossary of Acronyms

BDC	Broadland District Council
BS	British Standard
BSI	British Standards Institution
Cefas	Centre for Environment, Fisheries and Aquaculture Science
CIA	Cumulative Impact Assessment
DCO	Development Consent Order
DECC	Department for Energy and Climate Change
DEFRA	Department for the Environment and Rural Affairs
DEL	Dudgeon Extension Limited
DEP	Dudgeon Offshore Wind Farm Extension Project
DMRB	Design Manual for Roads and Bridges
DOW	Dudgeon Offshore Wind Farm
EC	European Commission
EIA	Environmental Impact Assessment
EPP	Evidence Plan Process
EPS	European Protected Species
EPUK	Environmental Protection United Kingdom
EQS	Environmental Quality Standards
ES	Environmental Statement
ETG	Expert Topic Group
EU	European Union
GIS	Geographical Information System
HVAC	High-Voltage Alternating Current
HVDC	High-Voltage Direct Current
IPC	Infrastructure Planning Commission
IROPI	Imperative Reasons of Overriding Public Interest
ISO	International Standards Organisation
km	Kilometre
LPA	Local Planning Authority
MW	Megawatts
NNDC	North Norfolk District Council

Book of Reference - Schedule of Changes

Doc. No. C282-RH-Z-GA-00011 4.1.2

kNorCC	Norwich City Council
NP	National Park
NPPF	National Planning Policy Framework
NPS	National Policy Statement
NSIP	Nationally Significant Infrastructure Project
OS	Ordnance Survey
OWF	Offshore Wind Farm
PEIR	Preliminary Environmental Information Report
PPG	Planning Practice Guidance
PPV	Peak Particle Velocity
PRA	Preliminary Risk Assessment
SEL	Scira Extension Limited
SEP	Sheringham Offshore Wind Farm Extension Project
SNC	South Norfolk Council
SNS	Southern North Sea
SoS	Secretary of State
SOW	Sheringham Shoal Offshore Wind Farm
TEU	Treaty of the European Union
UK	United Kingdom
UN	United Nations





Dudgeon Offshore Wind Farm Extension Project (DEP)	The Dudgeon Offshore Wind Farm Extension onshore and offshore sites including all onshore and offshore infrastructure.
DEP offshore site	The Dudgeon Offshore Wind Farm Extension consisting of the DEP wind farm site, interlink cable corridors and offshore export cable corridor (up to mean high water springs).
DEP onshore site	The Dudgeon Offshore Wind Farm Extension onshore area consisting of the DEP onshore substation site, onshore cable corridor, construction compounds, temporary working areas and onshore landfall area.
DEP North array area	The wind farm site area of the DEP offshore site located to the north of the existing Dudgeon Offshore Wind Farm
DEP South array area	The wind farm site area of the DEP offshore site located to the south of the existing Dudgeon Offshore Wind Farm
DEP wind farm site	The offshore area of DEP within which wind turbines, infield cables and offshore substation platform/s will be located and the adjacent Offshore Temporary Works Area. This is also the collective term for the DEP North and South array areas.
European site	Sites designated for nature conservation under the Habitats Directive and Birds Directive. This includes candidate Special Areas of Conservation, Sites of Community Importance, Special Areas of Conservation, potential Special Protection Areas, Special Protection Areas, Ramsar sites, proposed Ramsar sites and sites compensating for damage to a European site and is defined in regulation 8 of the Conservation of Habitats and Species Regulations 2017, although some of the sites listed here are afforded equivalent policy protection under the National Planning Policy Framework (2021) (paragraph 176) and joint Defra/Welsh Government/Natural England/NRW Guidance (February 2021).
Evidence Plan Process (EPP)	A voluntary consultation process with specialist stakeholders to agree the approach, and information to support, the EIA and HRA for certain topics.
Expert Topic Group (ETG)	A forum for targeted engagement with regulators and interested stakeholders through the EPP.



	T				
Grid option	Mechanism by which SEP and DEP will connect to the existing electricity network. This may either be an integrated grid option providing transmission infrastructure which serves both of the wind farms, or a separated grid option, which allows SEP and DEP to transmit electricity entirely separately.				
Horizontal directional drilling (HDD) zones	The areas within the onshore cable route which would house HDD entry or exit points.				
Infield cables	Cables which link the wind turbine generators to the offshore substation platform(s).				
Interlink cables	Cables linking two separate project areas. This can be cables linking:				
	1) DEP South array area and DEP North array area				
	2) DEP South array area and SEP				
	3) DEP North array area and SEP				
	1 is relevant if DEP is constructed in isolation or first in a phased development.				
	2 and 3 are relevant where both SEP and DEP are built.				
Interlink cable corridor	This is the area which will contain the interlink cables between offshore substation platform/s and the adjacent Offshore Temporary Works Area.				
Integrated Grid Option	Transmission infrastructure which serves both extension projects.				
Jointing bays	Underground structures constructed at regular intervals along the onshore cable route to join sections of cable and facilitate installation of the cables into the buried ducts.				
Landfall	The point at the coastline at which the offshore export cables are brought onshore, connecting to the onshore cables at the transition joint bay above mean high water				
Offshore cable corridors	This is the area which will contain the offshore export cables or interlink cables, including the adjacent Offshore Temporary Works Area.				



Offshore export cable corridor	This is the area which will contain the offshore export cables between offshore substation platform/s and landfall, including the adjacent Offshore Temporary Works Area.
Offshore export cables	The cables which would bring electricity from the offshore substation platform(s) to the landfall. 220 – 230kV.
Offshore scoping area	An area presented at Scoping stage that encompassed all planned offshore infrastructure, including landfall options at both Weybourne and Bacton, allowing sufficient room for receptor identification and environmental surveys. This has been refined following further site selection and consultation for the PEIR and ES.
Offshore substation platform (OSP)	A fixed structure located within the wind farm site/s, containing electrical equipment to aggregate the power from the wind turbine generators and convert it into a more suitable form for export to shore.
Offshore Temporary Works Area	An Offshore Temporary Works Area within the offshore Order Limits in which vessels are permitted to carry out activities during construction, operation and decommissioning encompassing a 200m buffer around the wind farm sites and a 750m buffer around the offshore cable corridors. No permanent infrastructure would be installed within the Offshore Temporary Works Area.
Onshore cable corridor	The area between the landfall and the onshore substation sites, within which the onshore cable circuits will be installed along with other temporary works for construction.
Onshore export cables	The cables which would bring electricity from the landfall to the onshore substation. 220 – 230kV.
Onshore Substation	Compound containing electrical equipment to enable connection to the National Grid.
Order Limits	The area subject to the application for development consent, including all permanent and temporary works for SEP and DEP.
PEIR boundary	The area subject to survey and preliminary impact assessment to inform the PEIR.
Separated Grid Option	Transmission infrastructure which allows each project to transmit electricity entirely separately.



Book of Reference - Schedule of Changes

Doc. No. C282-RH-Z-GA-00011 4.1.2

Rev. A

Sheringham Shoal Offshore Wind Farm Extension Project (SEP)	The Sheringham Shoal Offshore Wind Farm Extension onshore and offshore sites including all onshore and offshore infrastructure.
SEP offshore site	Sheringham Shoal Offshore Wind Farm Extension consisting of the SEP wind farm site and offshore export cable corridor (up to mean high water springs).
SEP onshore site	The Sheringham Shoal Wind Farm Extension onshore area consisting of the SEP onshore substation site, onshore cable corridor, construction compounds, temporary working areas and onshore landfall area.
SEP wind farm site	The offshore area of SEP within which wind turbines, infield cables and offshore substation platform/s will be located and the adjacent Offshore Temporary Works Area.
Study area	Area where potential impacts from the project could occur, as defined for each individual Environmental Impact Assessment (EIA) topic.
The Applicant	Equinor New Energy Limited. As the owners of SEP and DEP, Scira Extension Limited and Dudgeon Extension Limited are the named undertakers that have the benefit of the DCO. References in this document to obligations on, or commitments by, 'the Applicant' are given on behalf of SEL and DEL as the undertakers of SEP and DEP.

Status: Final



Doc. No. C282-RH-Z-GA-00011 4.1.2

Rev. A

1 Book of Reference - Schedule of Changes

Page 10 of 24

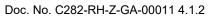
Classification: Open Status: Draft



Plot Number(s)	Part	Date of Change	Deadline/Revision	Contact Name	Nature of Land Interest	Change Made	Reasons for Change
39-040	1	06/02/2023	Deadline 1 / Revision B	Network Rail Infrastructure Limited	Category 1	Removed Interest	Network Rail confirmed they do not have an interest over this plot
30-013, 30- 015, 30-016	1	06/02/2023	Deadline 1 / Revision B	The Executor of the Estate of the Late Elizabeth Ann Youngs	Category 1	Removed Interest	NK238542 sold to Sophie Mok and Gi Fay Mok
30-013, 30- 015, 30-016	1	06/02/2023	Deadline 1 / Revision B	Brendan Youngs	Category 1	Removed Interest	NK238542 sold to Sophie Mok and Gi Fay Mok
30-013, 30- 015, 30-016	1	06/02/2023	Deadline 1 / Revision B	Corrina Cunningham	Category 1	Removed Interest	NK238542 sold to Sophie Mok and Gi Fay Mok
30-013, 30- 015, 30-016	1	06/02/2023	Deadline 1 / Revision B	Sophie Mok	Category 1	Added Interest	Bought title NK238542 from the Executor of the Estate of the Late Elizabeth Ann Youngs, Brendan Youngs and Corrina Cunningham
30-013, 30- 015, 30-016	1	06/02/2023	Deadline 1 / Revision B	Gi Fay Mok	Category 1	Added Interest	Bought title NK238542 from the Executor of the Estate of the Late Elizabeth Ann Youngs, Brendan Youngs and Corrina Cunningham



Plot Number(s)	Part	Date of Change	Deadline/Revision	Contact Name	Nature of Land Interest	Change Made	Reasons for Change
07-001	1	06/02/2023	Deadline 1 / Revision B	Michael Leslie Jones	Category 1	Removed Interest	Sold NK468634 to David John Roger Hall
07-001	1	06/02/2023	Deadline 1 / Revision B	David John Roger Hall	Category 1	Added Interest	Bought NK468634 from Michael Leslie Jones
13-013, 13- 014, 13- 015, 13- 016, 14- 001, 14- 002, 14- 003, 14- 004, 14- 005, 14- 006, 14-007	1	06/02/2023	Deadline 1 / Revision B	Church Farm Partnership	Category 1	Removed Interest	Sold NK367867 and unregistered pieces of land to Ollands Investments (Farming) Limited
13-013, 13- 014, 13- 015, 13- 016, 14- 001, 14- 002, 14- 003, 14- 004, 14- 005, 14- 006, 14-007	1	06/02/2023	Deadline 1 / Revision B	Louise Frances Elizabeth Spink	Category 1	Removed Interest	Sold NK367867 and unregistered pieces of land to Ollands Investments (Farming) Limited
13-013, 13- 014, 13- 015, 13- 016, 14- 001, 14-	1	06/02/2023	Deadline 1 / Revision B	Judith Diane Agnew	Category 1	Removed Interest	Sold NK367867 and unregistered pieces of land to Ollands Investments (Farming) Limited





Plot Number(s)	Part	Date of Change	Deadline/Revision	Contact Name	Nature of Land Interest	Change Made	Reasons for Change
002, 14- 003, 14- 004, 14- 005, 14- 006, 14-007							
13-013, 13- 014, 13- 015, 13- 016, 14- 001, 14- 002, 14- 003, 14- 004, 14- 005, 14- 006, 14-007	1	06/02/2023	Deadline 1 / Revision B	Catherine Penelope Sampson	Category 1	Removed Interest	Sold NK367867 and unregistered pieces of land to Ollands Investments (Farming) Limited
13-013, 13- 014, 13- 015, 13- 016, 14- 001, 14- 002, 14- 003, 14- 004, 14- 005, 14- 006, 14-007	1	06/02/2023	Deadline 1 / Revision B	Ollands Investments (Farming) Limited	Category 1	Added Interest	Bought NK367867 and unregistered pieces of land from Catherine Sampson The Church Farm Partnership, Judith Diane Agnew and Louise Frances Elizabeth Spink
13-004, 13- 006	1	06/02/2023	Deadline 1 / Revision B	Robert Glover	Category 1	Change of Address	Change of address from 'Hope House, 66A Bracondale, NORWICH, Norfolk, NR1 2BE' to 'Saxthorpe Hall,



Schedule of Ch	nanges to plo	ot interests					
Plot Number(s)	Part	Date of Change	Deadline/Revision	Contact Name	Nature of Land Interest	Change Made	Reasons for Change
							Aylsham Road, Saxthorpe, NORWICH, NR11 7DE'
13-004, 13- 006	1	06/02/2023	Deadline 1 / Revision B	Elizabeth Glover	Category 1	Change of Address	Change of address from 'Hope House, 66A Bracondale, NORWICH, Norfolk, NR1 2BE' to 'Saxthorpe Hall, Aylsham Road, Saxthorpe, NORWICH, NR11 7DE'
01-001, 01- 002, 01- 003, 01- 004, 01- 009, 01-010	1, 4	06/02/2023	Deadline 1 / Revision B	The Queen's Most Excellent Majesty In Right of Her Crown The King's Most Excellent Majesty In Right of His Crown	Category 1	Name Change	Contact name updated to match current monarchy
13-014, 13- 015, 14- 001, 14- 002, 14- 006, 14-007	1	06/02/2023	Deadline 1 / Revision B	National Westminster Bank PLC	Category 2	Removed Interest	Change of ownership so mortgagee no longer relevant



Schedule of Changes to plot interests Nature of **Plot** Date of Land **Reasons for Change Part** Deadline/Revision **Contact Name Change Made** Number(s) Change Interest 39-014, 39-06/02/2023 Deadline 1 / Revision B Tarmac Removed No longer have Category 2 1 032 Interest benefitting rights Aggregates Limited over the plots Deadline 1 / Revision B David Ayton Key Category 1 18-007. 18-1 08/02/2023 Removed Contact is deceased 008, 18-Interest so the Executor of 009. 18the Estate of the 011, 18-Late David Ayton Keys will replace the 013, 18-014 interest 18-007, 18-1 08/02/2023 Deadline 1 / Revision B The Executor of Category 1 Added Interest Replaced the 008, 18the Estate of the interest of the Late 009, 18-Late David David Ayton Key 011, 18-Ayton Key 013, 18-014 16-003, 16-1, 2, 3 16/02/2023 Deadline 1 / Revision B Stark Energy Category 2 Removed Stark Energy Limited was bought by 004, 16-Limited Interest Docking Farm Solar 007. 16-Limited so they have 008. 16-009, 16-010 acquired all interests Deadline 1 / Revision B 1, 2, 3 16-003, 16-16/02/2023 Docking Farm Category 2 Added Interest Stark Energy Limited 004. 16-Solar Limited was bought by 007, 16-Docking Farm Solar Limited so they have 008, 16-009, 16-010 acquired all interests

Griffin Farms

Paul David

Watkinson

Limited

Category 1

Category 1

Removed

Removed

Interest

Interest

Plot no longer

Plot no longer

removed

removed

required so interest

required so interest

01/03/2023

01/03/2023

Deadline 2 / Revision C

Deadline 2 / Revision C

1

1

39-002, 39-

007, 39-009

39-002, 39-

003, 39-

007



Schedule of Changes to plot interests

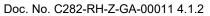
Plot Number(s)	Part	Date of Change	Deadline/Revision	Contact Name	Nature of Land Interest	Change Made	Reasons for Change
39-002, 39- 003, 39-009	1	01/03/2023	Deadline 2 / Revision C	Norfolk County Council	Category 1	Removed Interest	Plot no longer required so interest removed
39-002, 39- 003, 39- 007, 39-009	1	01/03/2023	Deadline 2 / Revision C	Unknown	Category 1	Removed Interest	Plot no longer required so interest removed
39-002, 39- 003, 39- 007, 39-009	1, 2, 3	01/03/2023	Deadline 2 / Revision C	Unknown	Category 2	Removed Interest	Plot no longer required so interest removed
39-003	1, 2, 3	01/03/2023	Deadline 2 / Revision C	Anglian Water Services Limited	Category 2	Removed Interest	Plot no longer required so interest removed
39-004	1	01/03/2023	Deadline 2 / Revision C	Anglian Water Services Limited	Category 1	Removed Interest	Plot no longer required so interest removed
39-004	1, 2, 3	01/03/2023	Deadline 2 / Revision C	South Norfolk District Council	Category 2	Removed Interest	Plot no longer required so interest removed
39-009	1	01/03/2023	Deadline 2 / Revision C	Felicity Mary Whitley	Category 1	Removed Interest	Plot no longer required so interest removed
39-009	1, 3	01/03/2023	Deadline 2 / Revision C	National Grid Electricity	Category 2	Removed Interest	Plot no longer required so interest removed
39-009	1	01/03/2023	Deadline 2 / Revision C	Rosemary Margaret Watkinson	Category 1	Removed Interest	Plot no longer required so interest removed
39-009	1	01/03/2023	Deadline 2 / Revision C	Switlana Steward	Category 1	Removed Interest	Plot no longer required so interest removed

Status: Final



Schedule of Changes to plot interests Nature of Plot Date of Land **Reasons for Change** Part Deadline/Revision **Contact Name Change Made** Number(s) Change Interest 28-012, 28-05/04/2023 Deadline 3 / Revision D Food Enterprise Removed Material Change of Category 1 1 013 Park Interest Order Limits, interest now under plots 28-026 and 28-027 28-012, 28-Honingham 05/04/2023 Deadline 3 / Revision D Category 1 Material Change of 1 Removed Order Limits, interest 013 Farms Limited Interest now under plots 28-026 and 28-027 28-012, 28-1 05/04/2023 Deadline 3 / Revision D Barclays Category 2 Removed Material Change of 013 Security Order Limits, interest Interest **Trustees Limited** now under plots 28-026 and 28-027 28-012, 28-1, 2, 3 05/04/2023 Deadline 3 / Revision D Broadland Category 2 Removed Material Change of Order Limits, interest 013 **District County** Interest Council now under plots 28-026 and 28-027 1, 2, 3 Material Change of 28-012, 28-05/04/2023 Deadline 3 / Revision D Category 2 Condimentum Removed Order Limits, interest 013 Limited Interest now under plots 28-026 and 28-027 1, 2, 3 Deadline 3 / Revision D Norfolk County Category 2 Material Change of 28-012. 28-05/04/2023 Removed 013 Council Order Limits, interest Interest now under plots 28-026 and 28-027 Material Change of 28-012. 28-1 05/04/2023 Deadline 3 / Revision D Orsted Hornsea Category 2 Removed Order Limits, interest 013 Project 3 Interest now under plots 28-

026 and 28-027



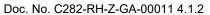


Schedule of Changes to plot interests Nature of **Plot** Date of Land Part Deadline/Revision **Contact Name Change Made Reasons for Change** Number(s) Change Interest 05/04/2023 Deadline 3 / Revision D Removed Material Change of 28-012, 28-1, 2, 3 Unknown Category 2 013 Interest Order Limits, interest now under plots 28-026 and 28-027 1, 2, 3 28-012 05/04/2023 Deadline 3 / Revision D Category 2 Material Change of National Removed Order Limits, interest Highways Interest Limited now under plot 28-027 Deadline 3 / Revision D 28-023, 28-1 05/04/2023 Food Enterprise Category 1 Added Interest Material Change of 024. 28-Park Order Limits, new 025. 28interests added 026, 28-027 28-023, 28-05/04/2023 Deadline 3 / Revision D Honingham Category 1 Added Interest Material Change of 1 024. 28-Farms Limited Order Limits, new 026, 28-027 interests added Deadline 3 / Revision D 28-023, 28-1, 2, 3 05/04/2023 Category 2 Added Interest Material Change of Barclays Security 024, 28-Order Limits, new 026. 28-027 **Trustees Limited** interests added 28-023. 28-1, 2, 3 05/04/2023 Deadline 3 / Revision D Broadland Category 2 Added Interest Material Change of Order Limits, new 024, 28-027 District County interests added Council 28-023, 28-1, 3 Eastern Power Material Change of Deadline 3 / Revision D Category 2 05/04/2023 Added Interest 024 Networks PLC Order Limits, new interests added 1, 2, 3 Material Change of 28-023, 28-Deadline 3 / Revision D Norfolk County Category 2 05/04/2023 Added Interest Order Limits, new 024, 28-Council 026. 28-027 interests added 28-025 1 05/04/2023 Deadline 3 / Revision D Norfolk County Category 1 Added Interest Material Change of Council Order Limits, new

interests added



Plot Number(s)	Part	Date of Change	Deadline/Revision	Contact Name	Nature of Land Interest	Change Made	Reasons for Change
28-023, 28- 024, 28-026	1, 2, 3	05/04/2023	Deadline 3 / Revision D	National Highways Limited	Category 2	Added Interest	Material Change of Order Limits, new interests added
28-023, 28- 024	1, 2, 3	05/04/2023	Deadline 3 / Revision D	Norwich City College of Further and Higher Education	Category 2	Added Interest	Material Change of Order Limits, new interests added
28-025	1	05/04/2023	Deadline 3 / Revision D	Norwich City College of Further and Higher Education	Category 1	Added Interest	Material Change of Order Limits, new interests added
28-023, 28- 024, 28- 026, 28-027	1, 2, 3	05/04/2023	Deadline 3 / Revision D	Orsted Hornsea Project 3	Category 2	Added Interest	Material Change of Order Limits, new interests added
28-023, 28- 024, 28- 026, 28-027	1, 2, 3	05/04/2023	Deadline 3 / Revision D	Broadland Food Innovation Centre	Category 2	Added Interest	Material Change of Order Limits, new interests added
28-023, 28- 024, 28- 026, 28-027	1, 2, 3	05/04/2023	Deadline 3 / Revision D	Condimentum Limited	Category 2	Added Interest	Material Change of Order Limits, new interests added
28-023, 28- 024, 28- 026, 28-027	1, 2, 3	05/04/2023	Deadline 3 / Revision D	Eurotek Engineering Limited	Category 2	Added Interest	Material Change of Order Limits, new interests added
28-023, 28- 024, 28- 026, 28-027	1, 2, 3	05/04/2023	Deadline 3 / Revision D	Fischer Farms (2) Limited	Category 2	Added Interest	Material Change of Order Limits, new interests added





Schedule of Changes to plot interests Nature of **Plot** Date of Land Deadline/Revision **Change Made Reasons for Change** Part **Contact Name** Number(s) Change Interest 28-023, 28-1, 2, 3 05/04/2023 Deadline 3 / Revision D Property Vision Category 2 Added Interest Material Change of 024, 28-(Norwich) Order Limits, new 026, 28-027 Limited interests added 1, 2, 3 05/04/2023 Category 2 Material Change of Deadline 3 / Revision D Anglian Water 28-024 Added Interest Services Limited Order Limits, new interests added 39-024, 39-20/04/2023 Deadline 4 / Revision E Yare Power Category 2 Removed Yare Power Limited 027, 39-Limited Interest was bought by 028, 39-Ashgreen 031, 39-**Energyfarm Limited** and have acquired 034, 39-036, 39all of Yare Power 037, 39-Limited's interests 038, 39-039. 39-040, 39-041, 39-042, 39-043 39-024, 39-20/04/2023 Deadline 4 / Revision E Ashgreen Yare Power Limited 1 Category 2 Added Interest 027, 39-Energyfarm was bought by

Limited

Ashgreen

Energyfarm Limited

028, 39-

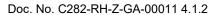
031, 39-



Schedule of Changes to plot interests

Plot Number(s)	Part	Date of Change	Deadline/Revision	Contact Name	Nature of Land Interest	Change Made	Reasons for Change
034, 39- 036, 39- 037, 39- 038, 39- 039, 39- 040, 39- 041, 39- 042, 39-043							and have acquired all of Yare Power Limited's interests
01-009, 01- 010	1, 4	25/04/2023	Deadline 4 / Revision E	The King's Most Excellent Majesty In Right Of His Crown	Category 1	Removed Interest	The Crown Estate confirmed they have no interest in the plots
07-012, 07- 013	1, 2, 3	28/04/2023	Deadline 4 / Revision E	Unknown	Category 2	Added Interest	Unknown rights interest required as the plots are unregistered land
07-013	1	28/04/2023	Deadline 4 / Revision E	Unknown	Category 1	Added Interest	Unknown ownership interest required as the plot is unregistered land
27-005	1, 2, 3	24/05/2023	Deadline 5 / Revision F	National Highways	Category 2	Removed Interest	National Highways rights do not extend over this plot
01-038, 01- 42	1	25/05/2023	Deadline 5 / Revision F	Sally Bain Sarah Bain	Category 1	Name Change	Contact name changed from Sally Bain to Sarah Bain
27-005	1, 2, 3	25/05/2023	Deadline 5 / Revision F	Unknown	Category 2	Added Interest	Unknown rights interest needed as it is an unregistered piece of land

Status: Final

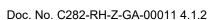




Schedule of Changes to plot interests Nature of Plot Date of Land **Part** Deadline/Revision **Change Made Reasons for Change Contact Name** Number(s) Change Interest 27-005 25/05/2023 Deadline 5 / Revision F Nicholas Category 1 Qualifier Party Qualifier not 1 Charles Gowing relevant removed 18-007, 18-07/06/2023 Deadline 5 / Revision F The Executor of Category 1 Address Address changed 1 from 'Old Farm, Old 008, 18the Estate of the Change 009, 18-Late David Friendship Lane, 011, 18-Ayton Key Eastgate, Cawston, NORWICH, Norfolk, 013, 18-014 NR10 4HQ' to 'c/o Mr Martin Smith, ClearView Financial Consultants Ltd, 1 Burgh Road, Aylsham, Norwich, Norfolk, NR11 6AJ'



Plot Number(s)	Date of Change	Revision	Change Made	Reasons for Change
39-005, 39-010	01/03/2023	Deadline 2 / Revision C	Plot Description amendment	Rights H no longer apply to the plots so have been removed from the plot description
28-002	05/04/2023	Deadline 3 / Revision D	Plot Description amendment	Plot size in description changed from 847 metres to 845 metres
28-009	05/04/2023	Deadline 3 / Revision D	Plot Description amendment	Plot size in description changed from 1258 metres to 1231 metres
28-010	05/04/2023	Deadline 3 / Revision D	Plot Description amendment	Plot size in description changed from 758 metres to 649 metres
28-011	05/04/2023	Deadline 3 / Revision D	Plot Description amendment	Plot size in description changed from 32441 metres to 49638 metres
28-014	05/04/2023	Deadline 3 / Revision D	Plot Description amendment	Plot size in description changed from 134 metres to 243 metres
28-015	05/04/2023	Deadline 3 / Revision D	Plot Description amendment	Plot size in description changed from 231 metres to 403 metres
28-016	05/04/2023	Deadline 3 / Revision D	Plot Description amendment	Plot size in description changed from 109 metres to 203 metres
28-018	05/04/2023	Deadline 3 / Revision D	Plot Description amendment	Plot size in description changed from 3063 metres to 1075 metres





Schedule of Changes to plots						
Plot Number(s)	Date of Change	Revision	Change Made	Reasons for Change		
28-019	05/04/2023	Deadline 3 / Revision D	Plot Description amendment	Plot size in description changed from 315501 metres to 17488 metres		
28-012	05/04/2023	Deadline 3 / Revision D	Plot Renumbering	Plot 28-012 no longer used and all interests fall under plot 28-027		
28-013	05/04/2023	Deadline 3 / Revision D	Plot Renumbering	Plot 28-013 no longer used and all interests fall under plot 28- 026		
09-005, 09-006, 09-007, 09-008, 09-009	25/04/2023	Deadline 4 / Revision E	Plot Description Amendment	Street names on plots and works plans need to match so 'Church Street' has been updated to 'Matlaske Road'		
38-001, 38-002, 38-003, 38-004, 38-005, 38-006	25/04/2023	Deadline 4 / Revision E	Plot Description Amendment	Street names on plots and works plans need to match so 'Norwich Road' has been updated to 'Main Road'		